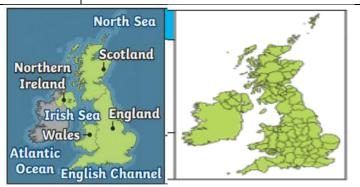
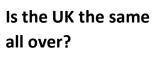


Cycle B Spring Term Year 3 /4 Geography Knowledge Organiser.

| Key Vocabulary | | | | | |
|---------------------|---|--|--|--|--|
| UK | UK England, Scotland, Wales and Northern Ireland. | | | | |
| country | An area of land with its own government, rules and borders. | | | | |
| capital city | An important city, often where the government works. | | | | |
| landmarks | A feature of a landscape or place that is easily recognised. It could be something made by people (a human feature) or something that occurred naturally (a physical feature). Big Ben is a landmark in London. | | | | |
| physical feature | A feature that has been formed by nature. | | | | |
| human feature | A feature that has been made or changed by humans. | | | | |
| Great Britain | England, Scotland and Wales. | | | | |
| prime meridian | An imaginary line which divides the Earth into the eastern and western hemispheres. | | | | |
| continent | A very large area of land made up of lots of countries including islands. | | | | |

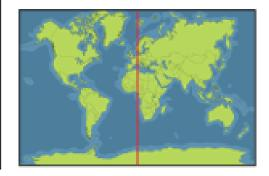


Main Learning



Climate Change, Settlement,





(Sticky) Knowledge & Skills that I need to remember

- I can demonstrate prior knowledge of the United Kingdom.
- I can use maps and atlases to locate countries
- I can understand and explain regions.
- I can locate the regions of the UK using maps and can describe some key physical & human geography features of the regions
- I can use precise geographical words when describing places.
- I can explain the role of geology in making different coast lines.

Counties include: Cheshire, Lancashire, Cornwall, Swansea, Flintshire, Aberdeenshire

| The UK | | | | | | | |
|---------------------|------|----|-----------------|---------------------|---|-----------------------|--|
| Country | Flag | | Capital City | Key Landmark | Key Rivers | High Ground | |
| England | | | London | Stonehenge | Thames | Pennines | |
| Scotland | > | < | Edinburgh | Ben Nevis | Tay | Grampian Mountains | |
| Wales | Ÿ, | 55 | Cardiff | Snowdon | Severn (also flows through England) | Cambrian Mountains | |
| Northern Ireland | | < | Belfast | Giant's Causeway | Bann | Sperrin Mountains | |



Geography Quiz 2

| Name | |
|------|--|
| | |

| | Question | А | В | С |
|---|--|---|---|---|
| 1 | Which flag has a red dragon on it? | Wales | Scotland | Northern Ireland |
| 2 | Where is the River Thames? | Belfast | Cardiff | London |
| 3 | What are the 4 countries of the United Kingdom? | England, Scotland, Wales and Northern Ireland | France, Scotland, Wales and Northern Ireland | Spain, Scotland, Wales and Northern Ireland |
| 4 | What is the tallest mountain in the UK called and where is it? | Snowdon, Wales | Scafell, Cumbria | Ben Nevis, Scotland |
| 5 | What region do you live in? | North East | North West | West Midlands |
| | Out of 10 how much have you enjoyed your learning | 1-4 | 5-8 | 9-10 |

Total

| Prior knowledge | % | 1 st Attempt | % | 2 nd attempt | % | 3 rd Attempt | % |
|-----------------|---|-------------------------|---|-------------------------|---|-------------------------|---|
| | | | | | | | |
| | | | | | | | |



What else have you learned?

(optional)