

## Cycle A Autumn Term Year 3 /4 Geography Knowledge Organiser.

#### **Key Vocabulary** settlement A village, town or city where people live. erosion When natural materials are worn away and transported to a different place. When material/sediment is moved and deposition dropped off in a different place. Something on the shore or seaside. coastal People who travel to a different place other tourists than their home. human Anything in an area that is not naturally geography occurring and that has been shaped by people. Country/region boundaries, buildings, roads, ports, language, religion, government. physical Anything in an area that is naturally occurring. Oceans, lakes, mountains, rivers, estuary, geography weather and climate patterns. An area of land and everything you can see on landscapes Time spent away from work relaxing. leisure source The start of a river is its source. This could be a spring on a hillside, a lake, a bog or marsh. A river may have more than one source. mouth The end of a river where it flows into the sea. another river or a lake. Buying and selling goods and services. trade More vocab civilization vallev latitude location cliff stack bay arch cave landforms transportation sediment tide defence irrigation hygiene waste disposal water supply beach industry

### Main Learning

Why did the earliest settlements grow up on a river?

#### reu kinedar

- Many of the places where people live today have existed for hundreds or even thousands of years.
- They were created by early settlers to the UK including Romans, Vikings, Anglo-Saxons.
- London AD 43, Grimsby AD 800, Milton Keynes - AD 1967













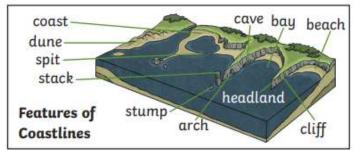
# (Sticky) Knowledge & Skills that I need to remember

- I can explain why rivers were so important in the Neolithic, Bronze and Iron Ages
- I can find the countries where 4 ancient civilizations grew and notice they are all in a line
- I can find the common geographical feature that links 4 ancient civilizations
- I can describe what a coast is and why coasts are important
- I can recognise the key physical and human features of the UK coastline and use a map to find the features
- I can explain why the coastline needs to be protected





What Did Meed to Have?	What Would Have Liked to Have?	What Would Needed?				
shelter     water     food	transport links     healthcare     electricity	<ul><li>entertainment</li><li>friends</li><li>shops</li></ul>				





# Geography Quiz 1

Name										
IVAIIIC	 	 		• •	 ٠.	٠.	٠.		 	

	Question	А	В	С		
1	Why were settlements built on rivers?	Water supply, transport and fishing	Water supply and water sports	Water supply and train spotting		
2	What are the 4 ancient civilisations?	Shang Dynasty, Egypt, Sumer & Indus Valley	Ancient Peru, Shang Dynasty, Egypt & Sumer	Ancient Peru, Shang Dynasty, Egypt & Ancient India		
3	What line are the Ancient civilisations on?	Line of latitude	Equator	Line of longitude		
4	Which rivers are the civilisations on?	River Tigris and River Euphrates River Indus River Huang He River Nile	River Mersey River Indus River Huang He River Nile	River Dee River Euphrates River Huang He River Nile		
5	What does coast mean?	the land next to the sea	a town	a city		
6	What is the human geography of coasts?	ports	beach	dune		
7	What is the physical geography of coasts?	Estuary, bay, cliff, arch, stack, cave	ports	Souvenir shop and fun fair		
8	What is a settlement?	A village, town or city where people live.	A deserted place.	A bus route.		
9	What is a river?	A large natural stream of water flowing in a channel to the sea, a lake or another river.	A man-made waterway.	A large area of water surrounded by land.		
10	What is the start of a river called?	source	bay	tributary		
11	Out of 10 how much have you enjoyed your learning	1-4	5-8	9-10		

### Total

Prior knowledge	%	1 <sup>st</sup> Attempt	%	2 <sup>nd</sup> attempt	%	3 <sup>rd</sup> Attempt	%



# What else have you learned?

(optional)